CALIFORNIA COASTAL COMMISSION

South Coast District Office 301 E. Ocean Blvd, Suite 300 Long Beach, CA 90802-4325 Voice (562) 590- 5071



W13c

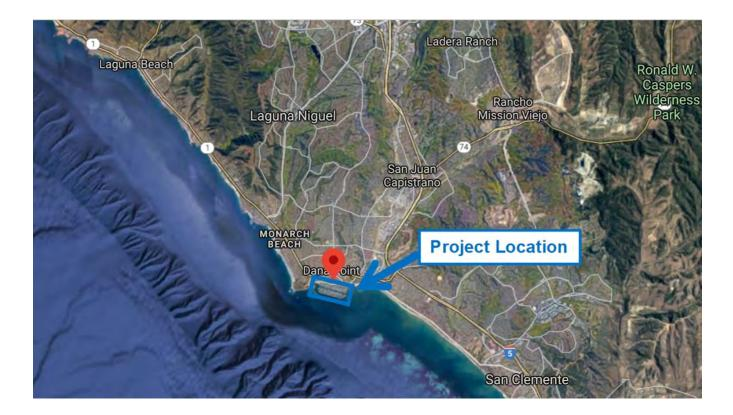
5-19-0971 (Dana Point Harbor Partners, LLC)

September 9, 2020

EXHIBITS

Table of Contents

- Exhibit 1 Vicinity Map and Project Location
- Exhibit 2 Harbor Maps
- Exhibit 3 Site Plan
- Exhibit 4 Proposed Project Design
- Exhibit 5 Public Access Areas
- Exhibit 6 Proposed Outer Basin Plans
- Exhibit 7 Boater Service Building Renderings
- Exhibit 8 Proposed Parkscape/Landscape Areas
- Exhibit 9 Parking
- Exhibit 10 Seawall/Revetment Repairs
- Exhibit 11 Regional Water Quality Board 401 Certificate
- Exhibit 12 2018 Eelgrass Map from Applicant
- Exhibit 13 CNDBB for Cactus Wren and Gnatcatcher
- Exhibit 14 Regional Harbor Monitoring Program Sampling Stations and Strata





California Coastal Commission 5-19-0971 Exhibit 1 – Vicinity Map and Project Location Page 1 of 1

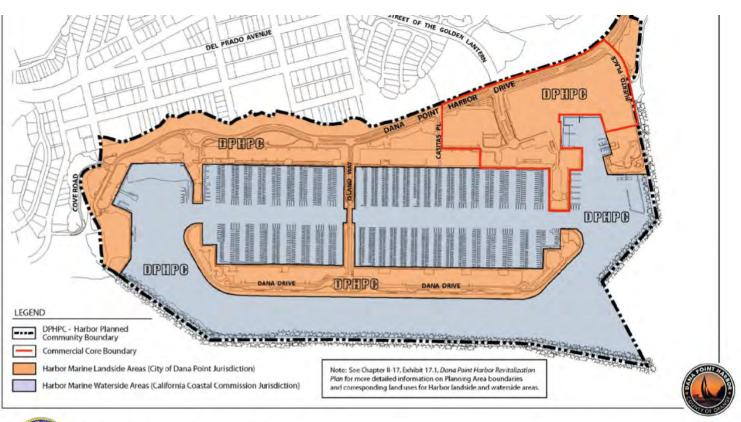




Dana Point Harbor REVITALIZATION PLAN & DISTRICT REGULATIONS Exhibit 1.1-2
PLANNING AREA MAP

California Coastal Commission 5-19-0971 Exhibit 2 – Harbor Maps Page 1 of 2

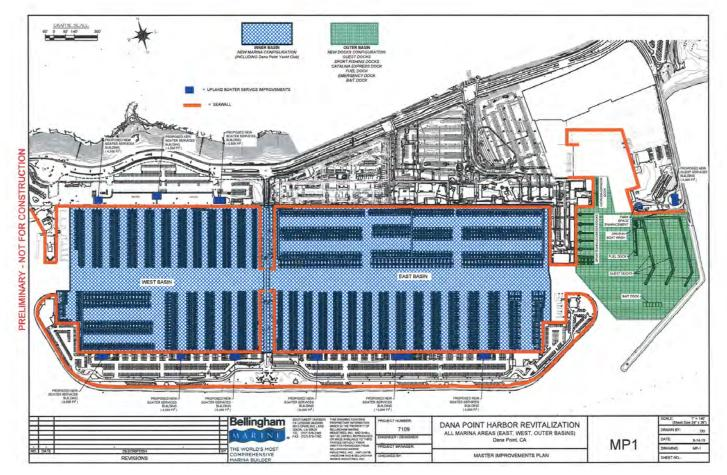
Planning Area	
1	Marine Services Commercial
2	Day Use Commercial
3	Visitor-Serving Commercial
4	Marine Commercial
5	Day Use Recreation
6	Educational / Institutional
7	Conservation
8	Education Basin
9 & 10	West and East Marinas
11 & 12	Marine Services and Harbor Entrance



🚯 Dana Point Harbor

Exhibit 1-1

California Coastal Commission 5-19-0971 Exhibit 2 – Harbor Maps Page 2 of 2

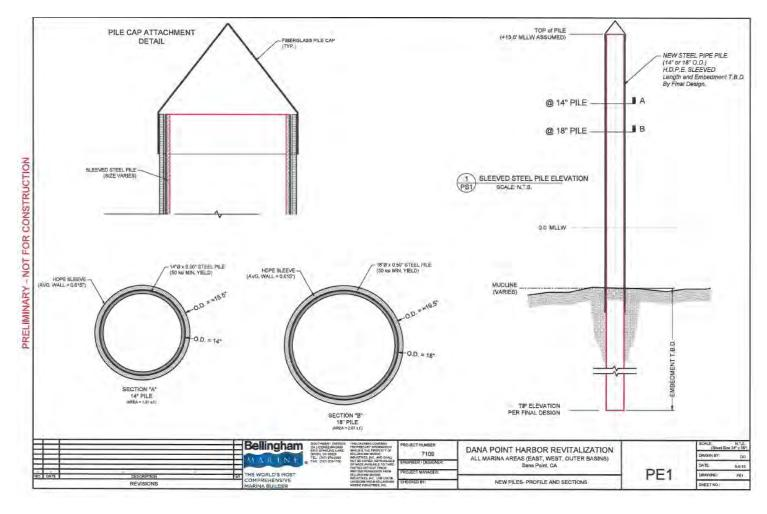


California Coastal Commission 5-19-0971 Exhibit 3 – Site Plan Page 1 of 1

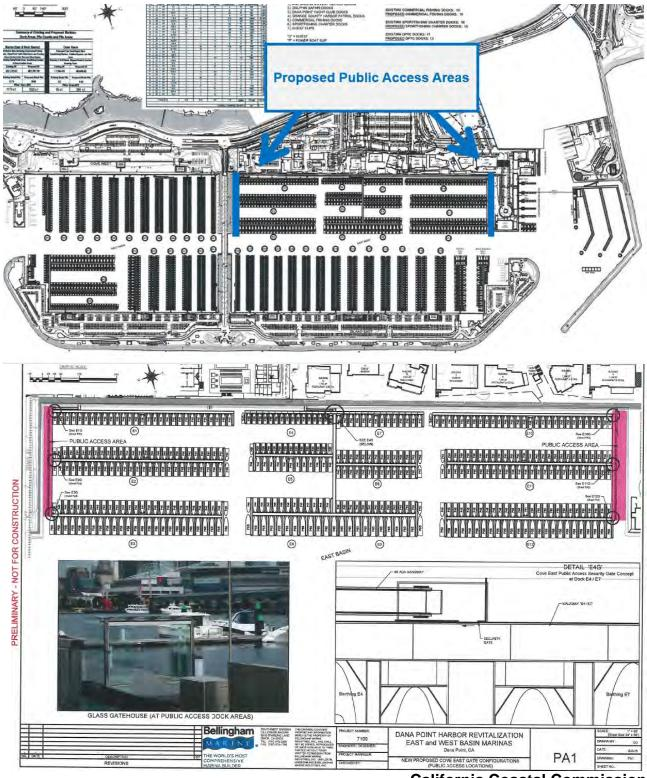
Typical Fiberglass Walers



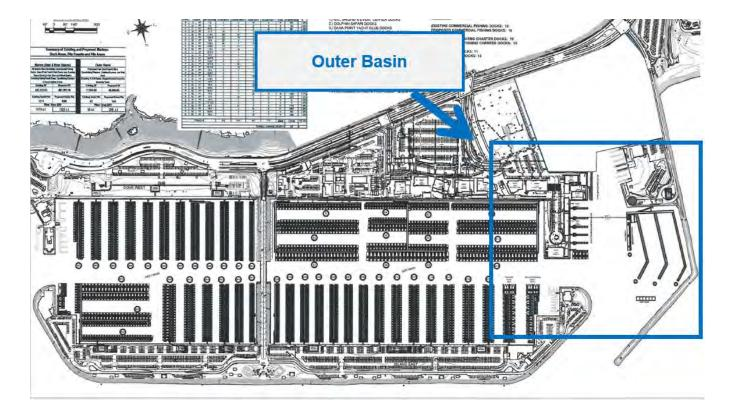
California Coastal Commission 5-19-0971 Exhibit 4 – Proposed Project Design Page 1 of 2

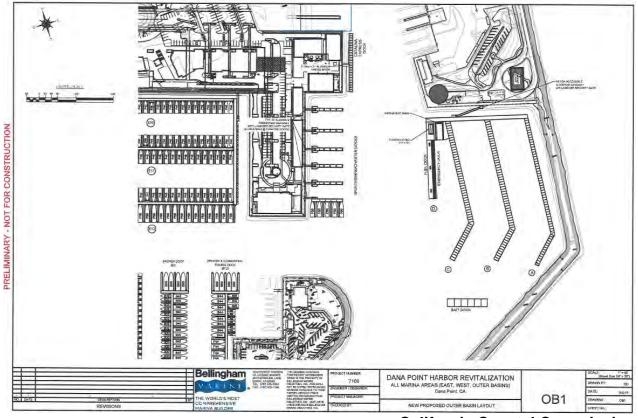


California Coastal Commission 5-19-0971 Exhibit 4 – Proposed Project Design Page 2 of 2



California Coastal Commission 5-19-0971 Exhibit 5 – Public Access Areas Page 1 of 1



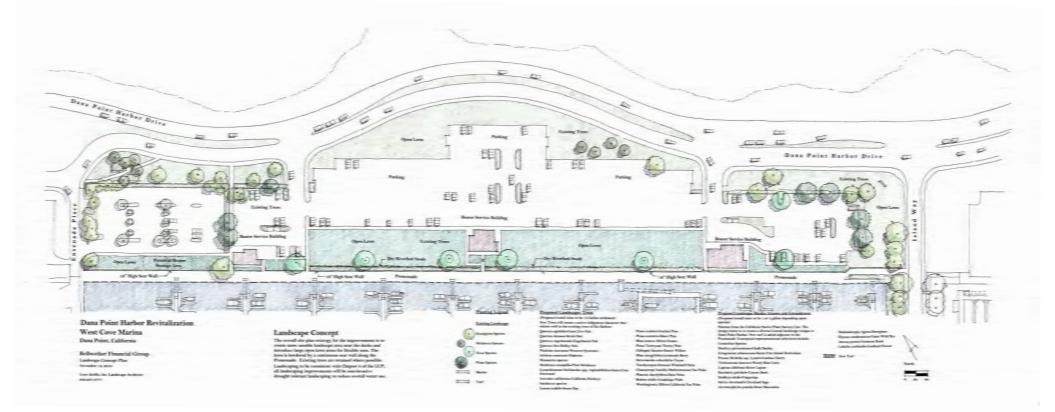


California Coastal Commission 5-19-0971 Exhibit 6 – Proposed Outer Basin Plans Page 1 of 1

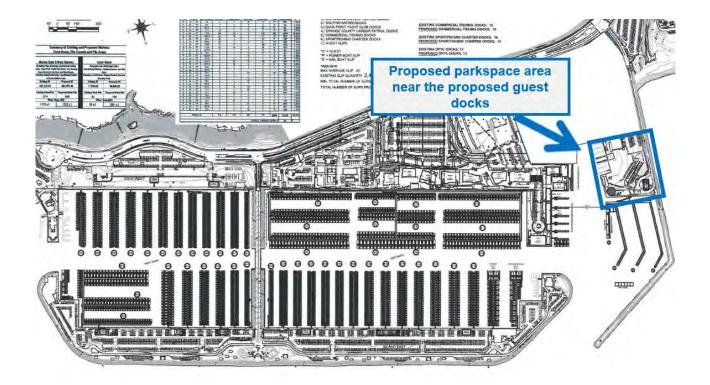


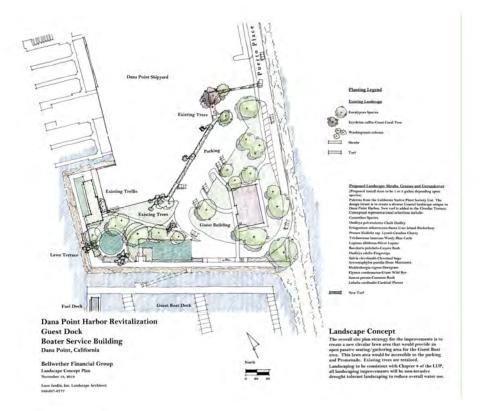


California Coastal Commission 5-19-0971 Exhibit 7 – Boater Service Building Renderings Page 1 of 1

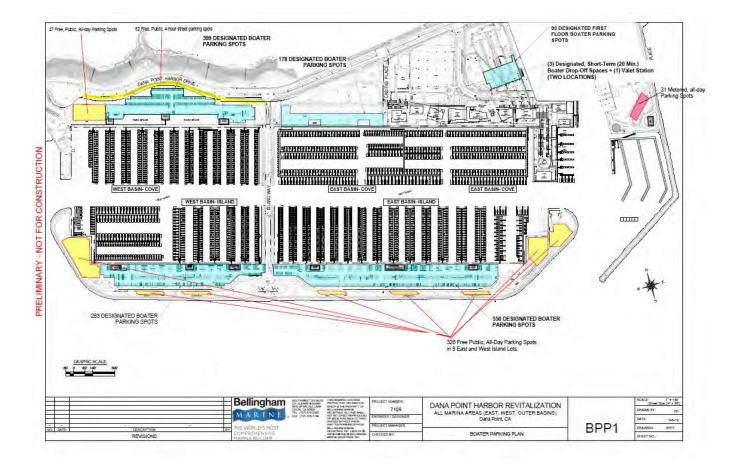


California Coastal Commission 5-19-0971 Exhibit 8 – Proposed Parkscape/Landscape Areas (Proposed landscape area along and adjacent to the public promenade) Page 1 of 2






California Coastal Commission 5-19-0971 Exhibit 8 – Proposed Parkscape/Landscape Areas (Proposed parkspace area near the proposed guest docks) Page 2 of 2



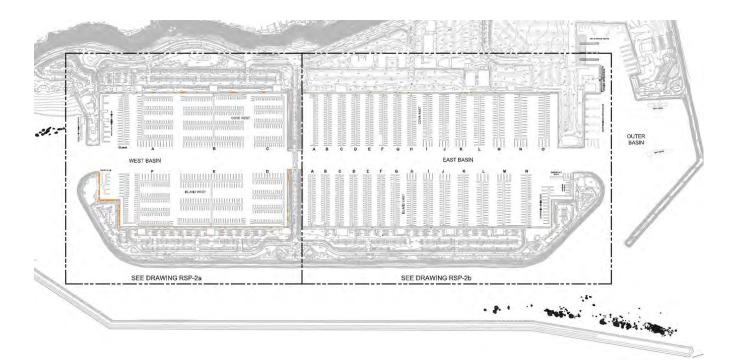
California Coastal Commission 5-19-0971 Exhibit 9 – Parking Page 1 of 1

Color	Item
Yellow	Public & Free Parking
Blue	Designated Boater Parking
	Spaces
Pink	Public & Metered Parking





California Coastal Commission 5-19-0971 Exhibit 10 – Seawall/Revetment Repairs (Repair Type 1) Page 1 of 3





California Coastal Commission 5-19-0971 Exhibit 10 – Seawall/Revetment Repairs (Repair Type 2) Page 2 of 3



California Coastal Commission 5-19-0971 Exhibit 10 – Seawall/Revetment Repairs (Repair Type 3) Page 3 of 3





San Diego Regional Water Quality Control Board

April 21, 2020

Mr. Joseph Ueberroth Dana Point Harbor Partners, LLC 610 Newport Center Drive, Suite 490 Newport Beach, 92660 In reply/refer to: R9-2020-0052:861154:dbradford

Subject: Clean Water Act Section 401 Water Quality Certification No. R9-2020-0052 for the Dana Point Harbor Revitalization Project

Mr. Ueberroth:

Enclosed find Clean Water Act Section 401 Water Quality Certification No. R9-2020-0052 (Certification) issued by the California Regional Water Quality Control Board, San Diego Region (San Diego Water Board) in response to the application submitted by Dana Point Harbor Partners, LLC for the Dana Point Harbor Revitalization Project (Project). A description of the Project and Project location can be found in the Certification and site maps which are included as attachments to the Certification.

Dana Point Harbor Partners, LLC is enrolled under State Water Resources Control Board Order No. 2003-017-DWQ as a condition of the Certification and is required to implement and comply with all terms and conditions of the Certification in order to ensure that water quality standards are met for the protection of wetlands and other aquatic resources. Failure to comply with this Certification may subject Dana Point Harbor Partners, LLC to enforcement actions by the San Diego Water Board including administrative enforcement orders requiring Dana Point Harbor Partners, LLC to cease and desist from violations or to clean up waste and abate existing or threatened conditions of pollution or nuisance; administrative civil liability in amounts of up to \$10,000 per day per violation; referral to the State Attorney General for injunctive relief; and, referral to the District Attorney for criminal prosecution.

Please submit all reports and information required under this Certification in electronic format via e-mail to <u>SanDiego@waterboards.ca.gov</u>. Documents over 50 megabytes will not be accepted via e-mail and must be placed on a disc and delivered to the San Diego Water Board, 2375 Northside Drive, San Diego, CA 92108. Each electronic document must be submitted as a single file, in Portable Document Format (PDF), and converted to text searchable format using Optical Character Recognition (OCR). All electronic documents must include scanned copies of all signature pages; electronic signatures will not be accepted. Electronic documents submitted to the San Diego Water Board must include the following identification numbers in the header or subject line: Certification No. R9-2020-0052:861154: dbradford.

HENRY ABARBANEL, PH.D., CHAIR | DAVID GIBSON, EXECUTIVE OFFICER

2375 Northside Drive, Suite 100, San Diego, California 92108-2700 | www.waterboards.ca.gov/sandiego

California Coastal Commission 5-19-0971 Exhibit 11 – Regional Water Quality Board 401 Certificate Page 1 of 1



Figure 3. Location of diver survey areas including substrate transects, pile summaries, and eelgrass coverage.

California Coastal Commission 5-19-0971 Exhibit 12 – 2018 Eelgrass Map from MTS Page 1 of 1



California Coastal Commission 5-19-0971 Exhibit 13 – CNDBB for Cactus Wren and Gnatcatcher Page 1 of 1



Figure 2-1a. Sampling Stations and Strata in Dana Point Harbor

California Coastal Commission 5-19-0971 Exhibit 14 – Regional Harbor Monitoring Program Sampling Stations and Strata (Water column and sediment sampling for several pollutants) Page 1 of 1